

Day Hiking:

Backpacking:

Mountain Biking:

On the Water:

Wildly Unique:

Trail

Cycling:







1845 Market Street | Suite 202 Camp Hill, PA 17011 717.236.7644 PAParksandForests.org

Don't subscribe? Sign up today at PAParksAndForests.org

Featuring places and activities from the April 2018 issue of Explore PA: Pennsylvania's Outdoors in Your Inbox

The Pennsylvania Parks and Forests Foundation's Pocket Guide to Recreation in The Pennsylvania Wilds



you dare. Walk observation deck if the glass-bottomed Sky sight. Casually stroll out to Viaduct is an impressive Above and below, Kinzua

I.5 miles of hardwood forest. Do not miss the Kinzua from down under and the easier General Kane Trail is Trail to the bottom of the canyon to see the bridge Take the steep and challenging half-mile Kinzua Creek

REFERENCES (For state parks or forests, visit DCNR.PA.gov)

Golden Eagle Trail: VisitPA.com/PA-Hiking/Golden-Eagle-

Pine Creek Trail: PACanyon.com/PineCreekRailTrail

The Trails at Jakes Rocks: TrailsatJakesRocks.com

Middle Allegheny River Water Trail: PFBC.PA.gov/

Susquehannock Trail: STC-Hike.org

WaterTrails/Alleg/TrailGuide.htm

Fireflies: PAFireflyFestival.org

Cherry Springs: CSSPDarkSkyFund.org

Bridge State Park visitors center.

2essons photo contest Photo by Dallas Runser, 2017 Parks & Forests Thru the

waterproot boots. Natural Area, it calls for travels through the Bog Moshannon State Park Hanne Trail at Black Since the 7.7-mile Moss

plueberries parts. Blueberry (loop) Trail section focuses on the bog and August, blueberries on the bush. The one-mile The payoff is a diverse ecosystem and, in July and

# DAY HIKES IN THE WILDS

duiet spot. trom parking lot to this Point State Park takes you of the Rim Trail at Colton stroller accessible section An easy, wheelchair or



additional PA Grand Canyon vistas. continue on the remainder of the I.5-mile Rim Trail for The more sure-tooted members of your party might

Woods Photography. 2018 State Parks Calendar Photo by Bernadette Chiaramonte Brown, Edge of the

резт дау ћіке. s'sinsvlysnn99 lishT 91863 once called the Golden many other hiking guides) Central Pennsylvania among (author of 50 Hikes in The late Tom Thwaites

is challenging and satisfying outing. most well-known feature. At a little over nine miles, it Raven's Horn is this Tiadaghton State Forest trail's

## BACKPACKING IN THE WILDS

shorter options and Susquehanock offers As a loop trail, the Susquehannock fits the bill. long trail, and the 85-mile A large region deserves a

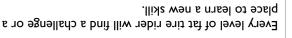


whole trail. a Circuit Hiker Award to those who complete the Susquehannock Trail Club maintains the trail and offers trails like the Donut Hole and Black Forest. The

Photo by York Hiking Club

## **WOUNTAIN BIKING IN THE WILDS**

partner organizations. Biking Association and its of International Mountain is an exciting new project The Trails at Jakes Rocks loops under development Vith over 30 miles of



Scenic Allegheny River X bliW IsnoitsN adT


of the Year) includes the Pennsylvania's 2017 River

snother day. The calm Allegheny mostly leaves the whitewater for town of Emlenton just upstream from the I-80 bridge. River Water Trail stretching from Kinzua Dam to the

ON THE WATER IN THE WILDS

The opening day of trout just jump in your boat. and winter and bass might are stocked in spring, fall, Park, where brook trout long at Parker Dam State Fishing is popular all year

quiet place to drop a line. season is always just a little busy but you can still find a



of the Mississippi. largest wild elk herd east bull elk bugling from the to sbruos ant yoins bra right (think September) Time your Wilds visit just

Photo by Radim Schreiber



Cherry Springs State Park. to the dark skies of complete without a visit the Wilds could be

in Cooksburg, River Road

office just off PA Route 36

Beginning at the park

River Road in Cook

and Tiadaghton state

cycling in the Wilds

You can't talk about

Creek Trail of the Tioga

Region without the Pine

yoine lliw niqs lufesceful spin will enjoy Road cyclists in search of a

Forest State Park.

", seids thgin" bns "eupinu"





miles beyond and you can see Clear Creek State Park

low-traffic miles to Clarington. Continue another few lives up to its name, following the Clarion River for nine

town of Wellsboro provides an ideal stopping or and campgrounds are available along the way, and the

trips or use it as a multi-day bike tour destination. Inns

CYLING IN THE WILDS

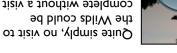
forests. Pedal this 62-mile rail-trail in a series of day





on the other side of the river!

starting destination.



the synchronous

When it comes to